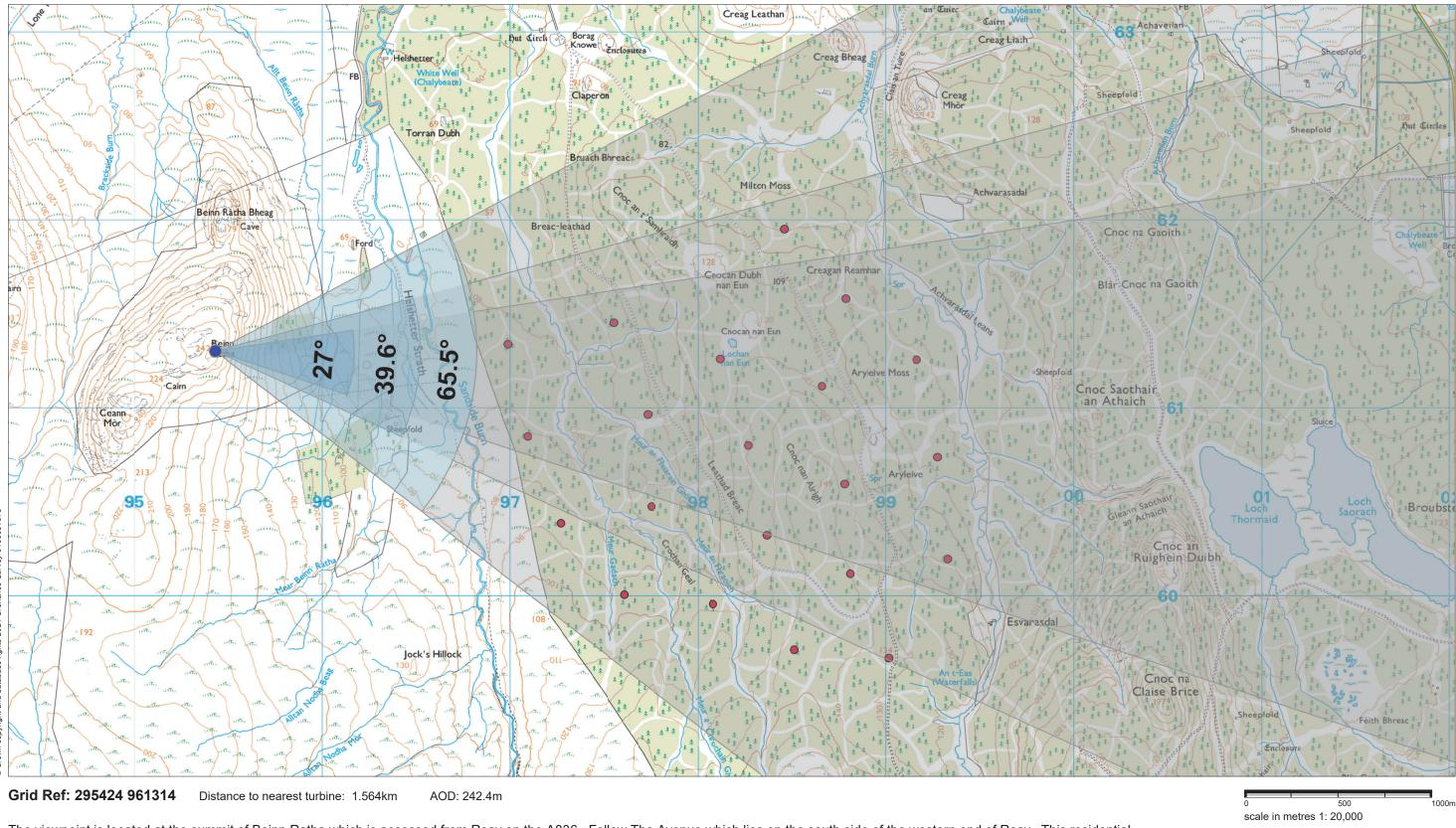
Viewpoint 15: Beinn Ratha



The viewpoint is located at the summit of Beinn Ratha which is accessed from Reay on the A836. Follow The Avenue which lies on the south side of the western end of Reay. This residential street continues into a track which leads to a single property named Achins. Having crossed Sandside Burn to the immediate south, a track branches off to the west and runs parallel to the electricity transmission line to the south. Where the track ends cross Brackside Burn and continue over the rough and marshy ground up the shoulder of Beinn Ratha. The viewpoint is situated at the summit of Beinn Ratha.

Viewpoint 15 **Beinn Ratha** Figure No. 9.105

Limekiln Wind Farm S36C Variation

Extent of 50mm single frame image



Viewpoint 15: Beinn Ratha

Distance to nearest turbine: 1.564km

Camera: EOS 5D Mark II

Focal length: 50mm vertical (27°) x 28mm horizontal (65.5°)

Camera height: 1.5m

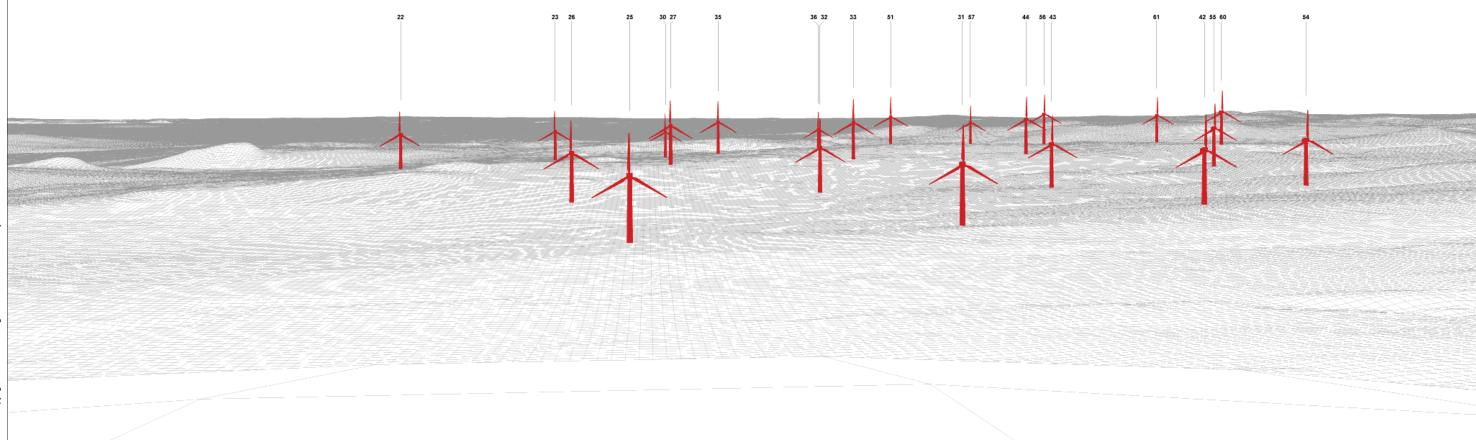
Date: 15/04/21


Time: 14:25

NOTE: Rev A - Baillie Hill operational wind turbines have been remontaged.

The images contained on this page and the following two pages are not representative of scale and distance from the actual viewpoint and show the wind farm development in its wider landscape context only.









Viewpoint 15: Beinn Ratha

Distance to nearest turbine: 1.564km

Camera: EOS 5D Mark II

Focal length: 50mm

Camera height: 1.5m

Date: 15/04/21

Time: 14:25



Viewpoint 15 Beinn Ratha