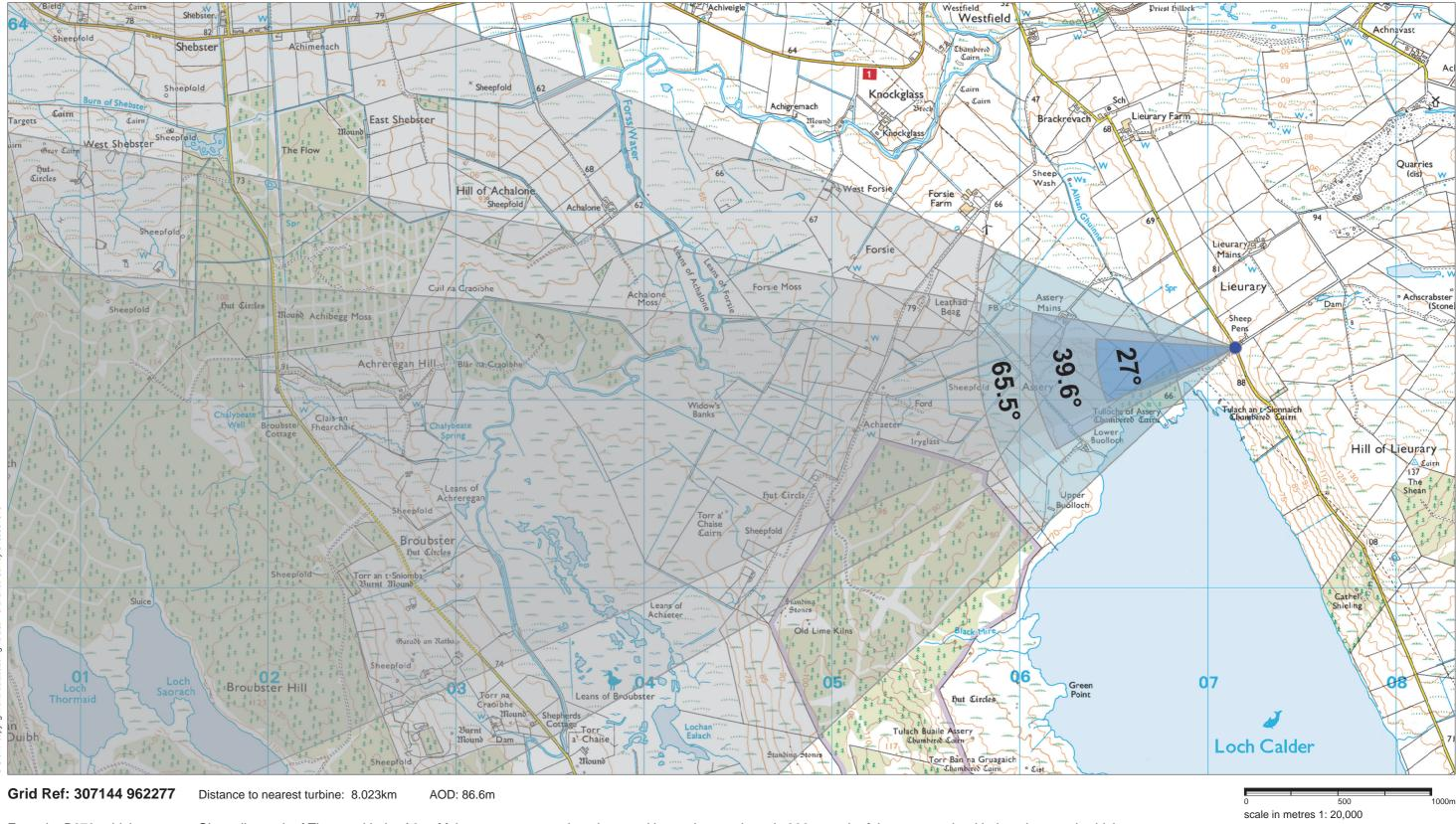
Viewpoint 8: Angler's Car Park, Loch Calder



From the B870, which connects Glengolly south of Thurso with the A9 at Mybster, turn west at the minor road located approximately 800m north of the crossroads with the minor road, which connects Halkirk to the east. The minor road passes along the eastern shore of Loch Calder. Once parallel with the northern end of the loch there is a small car park to the east for fishermen. The viewpoint lies opposite the car park, on the western side of the road, close to the wooden seats.

Viewpoint 8

Angler's Car Park, Loch Calder
Figure No. 9.98

Limekiln Wind Farm S36C Variation

Extent of 50mm single frame image



Viewpoint 8: Angler's Car Park, Loch Calder

Distance to nearest turbine: 8.020km

Camera: EOS 5D Mark II


Focal length: 50mm vertical (27°) x 28mm horizontal (65.5°)


Camera height: 1.5m

Date: 12/04/21

Time: 13:04

The images contained on this page and the following two pages are not representative of scale and distance from the actual viewpoint and show the wind farm development in its wider landscape context only.







Viewpoint 8: Angler's Car Park, Loch Calder

Distance to nearest turbine: 8.020km

Camera: EOS 5D Mark II

Focal length: 50mm

Camera height: 1.5m

Date: 12/04/21

4/21 Time: 13:04



Viewpoint 8: Angler's Car Park, Loch Calder